
Division Avenue, S.

1-11 Division S. Cody Hotel. Built as "The Warwick," a fashionable 4-story residential family hotel, in 1887. The Cody family, which built the hotel and later assumed its active



management, gave the building its family name in 1893. The 5-story addition to the south was built in 1900. "Buffalo Bill" Cody, a cousin of the Grand Rapids family, was a frequent guest. He provided the huge buffalo heads which once adorned the hotel's lobby. In 1948, the businesses here included Elliott's Cigar Store (on the corner in the photograph); at 3 Division S., James Gilmartin's restaurant; at 7 Division S., Wes Ramey's Bar (which can be seen in the photograph in the 5-

story portion of the hotel); and at 11 Division S., the Chung King Cafe. Razed by Capitol Wrecking in June, 1958. (Photo: c. 1948, Morrow postcard collection.)

1

07/01/2004 9350 Pitsch City Centre Parking Ramp. **2-16 Division S.** Livingston Hotel. This 6-story brick building burned on the night of April 1, 1924, with the loss of seven lives and numerous injuries. The burning of the



Livingston ultimately made possible the widening of Division Avenue. After the walls were torn down, the foundation and ruins of the hotel remained as a grim reminder of the fire for some years. In 1931, the City undertook the widening project, tearing the fronts off buildings on the east side of Division from Fulton all the way to Hall Street. (Photos: top, painting by Mathias J. Alten, *Division and Monroe Ave.*, 1915, from the collection of Elizabeth Sherk and Sandra Robell, in *Now at the Grand Rapids Art Museum*, Fall, 1999, p. 5. The top of the Livingston Hotel appears in the background. Bottom: c. 1910, Morrow postcard collection.)



- 2-12 Division S. The Davenport-McLachlan Building was constructed on the site of the old Livingston Hotel in 1947. Designed as a subdued Art Deco 6-story building for Davenport Institute, the building was stopped at two floors due to lack of funds. Raymond M. Ehinger opened the Ehinger Shoe Co. and gained a national reputation as a specialty shoe vendor, specializing in narrow-width shoes. In the early 1960's, he moved the store onto Monroe Avenue, and in 1984 into the new City Centre, where it remained until the store closed in 1987. Mr. Ehinger died March 14, 1995. Junior Achievement occupied the building for some years in the 1980's and 1990's. Brian Winkelmann was the architect in 2005-06 when the decision was made to complete the building according to its original design.
- 13-17 Division S. Lifestyle Properties, Inc., planned to occupy this 2-story building by summer, 1999. With 8,400 square feet of space to lease, the ground floor was to be used for commercial purposes, with four 1-bedroom apartments on the second floor.

21 Division S. Located in the north half of the first floor of the McMullen Building, the Club 21 was a prominent night spot, operating from the 1930's at least through the



1940's. The 1948 city directory entry "Grand Rapids' reads. only theatre restaurant, fine food. the best in entertainment right from Broadway, new modern interior, and а friendly atmosphere that is so enjoyable, we have a reservation for you." Fozee S. Yared was the owner. On Saturday afternoons families with children could enjoy a suitable floor show. (Photo: About 1937. Courtesy of Mary Ann Palmer, Lillian, AL, August 13,

2001.)

25 Division S. McMullen Building (city directories in the 1940's and 1950's refer to it as the *McCullen* Building). This 6-story commercial structure was built in 1888-90. The former home of the Zondervan bookstore, it has about 48,000 square feet of leasable space. Architects DeWinter & Richard Craig and Visser Brothers Construction worked at restoring the building in 1998-99 at a cost of more than \$3 million.

26-32 09/21/67 2513 Capitol

- 40-60 Division S. Verne Barry Place, named after the late chairman of the Downtown Development Authority, is a residential and commercial project managed by Dwelling Place, Inc. It has 116 affordable apartments with two more at market rate; 15,375 square feet of commercial space; and a 44-space parking deck for the residents. The complex cost \$15.1 million for renovation and new construction. (*GRBJ*, May 30, 2006, p. B7.)
- 45 Division S. Home to Dan Navarro's popular Alma Latina restaurant from about 1980 to 2005, this structure was built in the late 1870's or early 1880's. Cornerstone Architects renovated the building in 2006.
- 51-53 08/01/57 ---- Capitol Conger Bldg. Photo in GRPL, 125-0963.
- 55-59 08/01/57 ---- Capitol Ryskamp Bldg. Photo in GRPL, 125-0963.
- 61 02/14/79 5698 Pitsch Fire cleanup. Water cutoff.
- 70-72 06/16/67 2441 Pitsch

71-75 Division S. The Donovan Building, at the northwest corner of Division and Oakes, was built in 1911 on the site of the former Kalamazoo House hostelry, once a



popular overniaht destination for stagecoach travelers, operated in the 1870's and 1880's by Gabriel Saliers. The 3-story brick structure has 27,000 square feet of floor space, and was designed by the prominent local architectural firm Benjamin and Sons for the T.R. Donovan Clothing Co., owned by a Detroit clothier. It was occupied for many years by Wepman's Formal Wear. The building was purchased in 1997 by local dentist Eric English for \$275,000. While the first floor is retained as retail

space, the upper two floors have been converted into 12 apartments. (Cf. Mark Johnston, "Solved: Donovan Building: Homes for Heartside," *Grand Rapids Magazine*, May 2004, pp. 28-32. (Photo: *The Building Advocate*, Kent County Council for Historic Preservation, April, 1999.)

101 Division S. The Watson & Heald Building, built in 1884 to house a wholesale business and retail grocery. The upper two floors were known as the Glenhaven Hotel,



and years later as the Hillside Hotel. The 3-story brick structure has a total floor space of 31,500 square feet, and boasts an interior courtyard accessible from Oakes Street. Over the years, the building's storefronts were home to many businesses, while the upper floors were used for boarding. In the 1970's, Capitol Lunch operated its soup kitchen here. (Photo: J. Hamilton in G.R. *Press*, Thursday, December 14, 2000, p. A23.)

- 106-120 Division S. The former Douglas Brothers building, which for many years held a commercial kitchen supply house, was transformed into the Martineau Avenue of the Arts in 2006. This is a mixed-use development for individuals and organizations involved in the arts and art-related business. It includes 13,000 square feet of commercial space and 23 rent-restricted live/work units. Dwelling Place served as the developer and invested \$10.5 million in the project.
- 112-118 11/01/61 580 Staggs Partial photo in GRPL, 125-E1070.
- 136 Division S. Chaffee Apartments. This 1888 building went through the Division Avenue facelift in 1931, and three fires and severe weather damage in the 1990's. It was purchased by Dwelling Place, Inc., in 1998 and renovated into eight one-bedroom apartments averaging 600 square feet on the top two floors, with room for two businesses on the ground floor. The building received the 1999 Neighborhood Business Award for best façade.

201-05 Division S. This 3-story brick building was constructed in 1887, and for many years housed the Winegar Furniture Co. The building was gutted by a \$1.1 million fire at



9:45 p.m., Thursday, March 30, 1995. The rear 5-story portion of this building was torn down on April 19, 1995. The remaining shell along Division and Cherry was deemed to be hazardous, and was razed in the middle of May, 1995. (Photo: GRPL 273, March 31, 1995.)

201-05 04/04/95 8486 Fenstermacher Excavating, Big Rapids

209 Division S. The Peck Block, a 3-story red brick commercial built in 1910 and known as the Palatine Building, was a rooming house for traveling furniture buyers. For many years (in 1993), it was the home of the Nye Uniform Co. The 2011 \$11 million renovation undertaken by Midland-based Brookstone Capital transformed the building into modern, affordable, apartments, renamed Division Park Avenue. As many features as possible were preserved, including the woodwork around the stairwells and a 3-story atrium. Architect Gary Breen of Concept Design Studio said the large atrium capitalized on daylight in older buildings, and is something new designs incorporate to be energy efficient.

225 Division S. Built 1906.

226 Partial photo in GRPL, 125-E0055.

228

230

232 Division S. 2-story brick flat. (Photo: north side view, GRPL 125-C018604, October 27, 1951.)



234

235 Division S. Kelsey Building.


236

239-43 Division S. 2-story brick store. (Photo: G.R.P.D., January 7, 1941.)





253 Division S. South Division School. (Photo: c. 1914, Morrow postcard collection.)



253 07/14/48 ----

Capitol

255 Division S. This one-story brick building was built in 1960. The architect was H.L. Colton Associates. The building was owned by Mr. and Mrs. Ivan Hull and leased to the Michigan Employment Security Commission. In 1986, it became the home of the Guiding Light Mission.

300 Division S.306 Division S. These two homes, in the center of the photo, stood just south of St.



Andrew's Cathedral. (Photo: courtesy of Budd Remer, from G.R. Police Dept. files, January 7, 1941.)

307 10/18/76 5149 Neighborhood Improvement--Loader & Dump

312

316

322-24 Division S. Grand Rapids Butchers Supply Co. This 2-story brick commercial on the northeast corner of Division and Goodrich had a store downstairs and two



apartments up. The building was 50' x 109', and had wood floors. (Photo: GRPL 287, May 20, 1977, 78203.)

322 10/03/86 7546 Riverside

323 Division S. The Herkimer Hotel was built in 1887 by a New York businessman who named it after a town in his home state. Just a few blocks from Union Depot, it served



as a bustling center for travelers during the early 1900's. It continued as an overnight lodging for salesmen into the 1960's; but by the 1970's, the Herkimer had become a home for transients, renting rooms by the week and the month instead of by the night. Steve and Dan Slot bought the hotel in 1978, restoring the woodwork and giving

the bar and the lobby a facelift. The Herkimer has 120 rooms and 13 apartments. In December, 1992, Dwelling Place of Grand Rapids had an option to buy the building for \$400,000. (Photo: Morrow postcard collection, c. 1911.)

334-60 Photo in GRPL, 125-H008925.

334-334½ Division S. This ancient wooden roadhouse-style structure on the southeast corner of Division and Goodrich likely dated from the 1850's, and in the mid-1870's housed the Our Lady of Mercy Academy under the direction of Mother Mary Joseph



Lynch, R.S.M. The academy lasted only a couple of years before Mother Mary Joseph's powerful temperament made her remaining under the jurisdiction of Father Patrick J. McManus of St. Andrew's impossible. By 1950, when this photo was taken, the main entrance on Division Avenue (at left) was actually into the basement, which housed a secondhand store. The upstairs living quarters had fallen into complete disrepair. (Photo: GRPL 273, c. 1950.)

334

342

344 Partial photo in GRPL, 125-E2508.

350 Division S. The father and the uncle of 1995 company president Judith Welch opened Uptown Cleaners at this location in 1935.

352-54 Photo in GRPL, 125-E2508.

353 Division S. Lenox Apartments, built 1911. Dwelling Place, Inc., purchased the Wepman Building in 1998 and undertook a \$2 million renovation. Six onebedroom and eight two-bedroom units were to occupy the top two floors, with three businesses on the first floor. First of America Bank opened a branch in the building in 1997. Wooden floors and skylights were featured on the interior, with exterior rear balconies and a clock tower.

360 Division S. Grand Rapids National Bank. This stately red brick bank building had five offices on the second floor. Although in excellent repair, when it did not sell for the




asking price of \$85,000, owner Mose D. Hattem had it torn down for parking for his restaurant across Wealthy Street. (Photo: GRPL 287, April 9, 1960, E3295.)

Capitol

360 12/01/60 83

401-19 Division S. This complex of four stores and six second-floor offices also included a warehouse with drive-in facilities and a large lot for parking on the south side



and at the rear. The building was newly sprinklered and remodeled in the mid-1960's after having served as a pharmacy for some years. (Photos: left, GRPL 287, December 6, 1965, F 3940; right, GRPL 287, May 27, 1965, E 6241.)

401-11 07/18/67 2461 Capitol Photos: GRPL, 125-E1538-39, H006642. **404-406 Division S.** Rivoli Theater, owned by George Mathews in 1931. The building was given a new front in the Division Avenue widening, and later became the Uptown



Theater. "Uptown" was a designation of several businesses on Division near Wealthy in the 1940's. The Uptown Hatters & Cleaners was at 350, the Uptown Bar at 445, and the Uptown Food Market at 501. The 1948 owner of the theater was Frank A. Kleaver of 1133 Giddings S.E. The 1960 owners were Al and Helen Johnson of Princeton, IN. The Uptown was still showing films in April, 1960, but had closed by October. The concrete, brick, and frame building stood on a 40' x 105' lot. It had wood floors and

a gas-fueled boiler, converted from a coal stoker. The ceiling height was 15 feet, and the seating capacity 400. There were two washrooms. After numerous unsuccessful listings, the theater was sold to Floyd Bloss on February 17, 1964, and converted into the controversial Capri Theater, showing adult films. It was destroyed by a \$50,000 fire on Monday, June 24, 1968, at 11:30 a.m. The front and rear walls of the building remained standing for some years, even though the roof had caved in and the structure Was unusable. (Photo: G.R. Real Estate Board, April 27, 1960, E 3967, in GRPL, Real Estate collection. At the time of this photo, the canopy, doors, and signage were red with white trim. An earlier color scheme had been a rather reserved dark brown.)

- 404 03/16/77 5039 Elois Jackson
- 410 Photo: City Archives, Engineering Dept., Series 6, Box 1, Folder 1, Division Avenue widening. Property data, 1931.
- 415 03/27/2002 9153 Irish Design Shell service station.
- 420 04/30/86 7492 home owner
- 432 Division S. Acapulco Restaurant. The building was originally a double storefront, with the north half built in 1924, the south half in 1927.

433 03/16/2001 9061 Pitsch

436-440 Division S. Built in 1923.

- 444-450 Division S. A Standard Oil gas station, built on an angle on the northeast corner of Division and Logan, and originally boasting a beautifully kept lawn in front.
- 453 10/17/66 2287 Edward Kalisz
- 455 Gas station.

- 500 Division S. 2-story brick dwelling. Photo: City Archives, Engineering Dept., Series 6, Box 1, Folder 1, Division Avenue widening. Property data, 1931.
- 504 Division S. 2-story frame dwelling. Photo: City Archives, Engineering Dept., Series 6, Box 1, Folder 1, Division Avenue widening. Property data, 1931.
- 505 House. Partial photo in GRPL 125-E2670.
- 508-510 Division S. 2-story frame dwelling.
- 512 Division S. A double storefront with an old 2-story frame dwelling in the rear. The stores were built in 1924.
- 517 03/14/90 8023

521-23-25-27-29

530	07/01/82	7148	Courtade
-----	----------	------	----------

533 06/17/88 7781

538	04/02/2001 Paiz Bros. Gr	9065 ocery.	Pitsch
540	04/02/2001 Grand Rapids	9066 s <i>Times</i> Buildin	Pitsch g.
541	04/23/70 Auto sales.	3462	Cooke
546	08/29/96	8670	Fenstermacher
548	10/28/94 Boulevard Ba	8453 Inquet Room.	Burned at 3:00 p.m., October 18, 1994.
551-5302/17	78 5491 2-story frame	•	borhood ImprovementCross
555	12/04/81 No cutoff.	7107	Campau Project
556			
557	1930 2-story frame d	welling.	
557-59 Auto s	sales.		
558	04/02/2001 Gray's Mainte	9067 enance.	Pitsch
561	1930 2-story frame d	welling.	
565	12/04/81 No cutoff.	7108	Campau Project
569	07/30/84 No cutoff.	7299	Pete Gilbert

601	02/09/81 2 water cutoffs	6084 S.	Campau Project
	07/24/81	7045	Campau Project
607			
611	02/09/81 2 water cutoffs	6085	Campau Project
	07/24/81	7046	Campau Project
615			
618	10/09/69	3186	West Applewhite, Jr.
624-26 Divisio	on S. G.J. Ha	rry Eikelkamp	built this brick and cer

624-26 Division S. G.J. Harry Eikelkamp built this brick and cement block building in 1932 to house his bicycle and lawn mower repair service.
624-26 04/02/2001 9075 Pitsch

625 10/03/96 8678 Courtade Old American Laundry Garage.

⁶³⁰ Photo: City Archives, Engineering Dept., Series 6, Box 1, Folder 1, Division Avenue widening. Property data, 1931.

634 Division S. The Otte Brothers' American Laundry and Cleaners, eventually occupying the entire block bounded by Division on the west, Haifley on the north,



Cornwall on the east, and Sycamore on the south, was in its final state a fine example of the Art Deco style. Before the Division Avenue widening in 1931, the north and south ends of the façade gave a massive granite impression. (Photo: Morrow postcard collection, c. 1925.)

Bierlein

634 05/18/98 8795

645 Division S. Kez Sayfee opened his restaurant here in 1937 and operated it at this location until 1969. The building was reopened as Bill's Retreat by Bill Dock in 1974.

700	•		gineering Dept., Series 6, Box 1, Folder 1, Property data, 1931.		
701-0305/30	/72 4187	Capito	bl		
705-07 03/15/61 263 H.R. Kelly 2-story brick store.					
714-716 Divis 714	sion S. 3-story 02/27/67	brick commerc 2372	sial, built in 1888. Houting & Meeusen		
715	07/18/95 3-story brick (8511 commercial.	Pitsch		
716	02/27/67	2371	Houting & Meeusen		
717	01/16/84 3 cutoffs.	7259	Neighborhood ImprovementPitsch		
718 Division S. An arched-roof brick garage.					
720 Division S. 2-story frame dwelling.					

720	02/27/67	2370	Houting & Meeusen	
722	•		jineering Dept., Series 6, Box 1, Folder 1 Property data, 1931.	Ι,
722	06/15/66	2187	Capitol	

726-728 Division S. Brick garage, built in 1927. Photo: City Archives, Engineering Dept., Series 6, Box 1, Folder 1, Division Avenue widening. Property data, 1931.

730 Division S. 2-story brick veneer commercial, built in 1927. An old store on the property had burned shortly before.
 Photo: City Archives, Engineering Dept., Series 6, Box 1, Folder 1, Division Avenue widening. Property data, 1931.

732-734 Division S. 2-story frame duplex with twin gables. Photo: City Archives, Engineering Dept., Series 6, Box 1, Folder 1, Division Avenue widening. Property data, 1931. 733-35-37-39 2-story frame stores.

736 Division S. The Harmer Block, built in 1905. Photo: City Archives, Engineering Dept., Series 6, Box 1, Folder 1, Division Avenue widening. Property data, 1931.
736 12/26/67 2595 Staggs

742-744 Division S. An old frame warehouse on this lot burned in 1929.

743

746-752 Division S. Giovanni Battista Russo came to Grand Rapids in 1902 from the small village of Montelepre, Sicily. He worked for the gas company until he saved enough money to establish his own business in 1905. His first small store was in East Grand Rapids at Reeds Lake. In 1908 he purchased the building on the northeast corner of Division and Franklin, at the heart of what was "Little Italy." His parents and siblings also worked with him. When his only son, Frank, was born in 1916, the company name was changed from "G.B. Russo Importer" to "G.B. Russo & Son." Five generations of the family have taken an active part in the business. The store, now on 29th Street, S.E., in Kentwood, is now owned by Frank's sons, John, Joe, Phil, and David. The portion of the building at 746-748 was built in 1929.

746-5408/16/91	8175	Riverside
----------------	------	-----------

749	06/09/97	8726	Courtade
149	00/09/97	0120	Countage

751 11/14/84 7338 Pitsch--Pete Gilbert

- 753 07/24/81 7049 Campau Project
- 756-758 Division S. Fletcher's Drug Store, a 3-story brick commercial with a dance hall on the top floor. Built in 1890.
- 757-5907/24/81 7050 Campau Project 2 water cutoffs.

800 05/09/2002 9166 Pitsch

The first units of the Campau Commons housing project were opened on July 11, 1968. For a description of the project and the way it altered this neighborhood, see <u>Commons Avenue, S.W.</u>

801	10/04/66 Gas station.	2272	Houting & Meeusen

807-09 07/2 1/71 3934 Urban Renewal--Pitsch 1-story brick store.

808 Division S. This building was originally the family home of the Ringuettes, who were related to Louis Campau. (Photo: G.R. Fire Dept., March 1, 1957.)



2-story frame dwelling attached to 807-09. Photo: GRPL, 125-Capitol.

- 814 07/15/96 8645 Pitsch Old Franklin Theater.
- 817-19 Frame stores. Photo in GRPL, Robinson/Capitol collection.
- 819-2510/15/70 3638 Urban Renewal Brick veneer building. Photo in GRPL, Robinson/Capitol collection.
- 822 12/05/62 1488 Wayne S. Miller To reuse sewer and water mains.

835 Division S. Old Kent Bank and drive-thru. The Grand Rapids Police Department opened a Community Relations Office on the second floor of this building on May					
16, 1968 835-37 02/01/72		Urban	RenewalPitsch		
839-41 0618/70 N) 3529 Mission.	Urban	Renewal		
	10/25/99 Campau Park	8931 pool.	S.F. Raymer		
845 0)1/25/71	3776	Urban RenewalPitsch		
849					
851					
853-55 <i>01/23/70</i> (Urban onnected to 85	RenewalPitsch 7.		
854					
856 F	Photo: GRPL,	, 125-C018591			
)8/25/70 Photo: GRPL,	3598 , 125-C036746	Urban Renewal S.		
859					
861					
863					
896					

914 Division S. This 1-story commercial building was totally destroyed by fire on Monday, November 8, 2004, at 10:55 a.m. The building was owned by Paul Huizingh, and was used by Florentino Guevara as a used car repair shop. A 1year license to conduct business in the building had expired approximately six months previously, and efforts to renew the license had been denied because of numerous code violations.

9201/2

935-37 05/21/	70	3498		Urban	Renewal
938	10/27/ Partial	80 demoli	6016 tion.		Great Lakes
939-41 05/21/	70	3500		Urban	Renewal
943-45 07/13/	70	3553		Urban	Renewal

- 943¹/₂ Division S. Fire on Wednesday, August 5, 1964, at 11:51 p.m., caused \$2,597.74 loss to this 1-story frame vacant apartment. Owner, Sam Trapani. Cause: children with matches.
- 944 03/20/68 2655 E. DeVries & Sons
- 947-4905/21/70 3499 Urban Renewal 2-story brick veneer store.

950 Division S. In 1966, Bill Dock established the Golden Glo Lounge at this location. He sold it in 1972, and it was later operated by Noel Webley as Noel's Lark. In 1998,

950



Roosevelt Tillman purchased the building and renamed it Half Moon II. (Photo: G.R. *Times*, October 29-November 4, 1999, p. 8.)

07/30/75

4915


951-5307/09/	70	3550		Urban	Renewal
954	09/11/	63	1643		Loren Pitsch
955-57 07/09/	70	3551		Urban	Renewal
958	04/28/	61	322		Don F. Nickel
960	04/28/	61	323		Don F. Nickel
964	04/28/	61	324		Don F. Nickel
966	04/28/ Will re	61 use sew	326 /er mair	٦.	Don F. Nickel
968	04/28/	61	325		Don F. Nickel

1000 09	/11/63 16	642 P.	itsch
---------	-----------	--------	-------

1001 Division S. Built about 1900 and long occupied as the Ferris Hotel, this building had fallen into disrepair for some years when purchased by Leslie Allen, Jr., James D. White, and Roosevelt Tillman. An \$875,000 renewal of the building won the trio the 1999 Neighborhood Business Award for best exterior renovation. Now the 3-story Ronald H. Brown Commerce Center, the building holds offices and serves as headquarters for the businessmen. It was named after the Secretary of Commerce for the Clinton administration who was killed in a plane crash in Yugoslavia.

1007-09	08/19/75	4866	Urban RenewalCross
1008-10	08/23/94	8434	Courtade
1011-13	07/22/75	4855	Urban RenewalPitsch
1012	08/23/94	8434	Courtade
1015			
1016	08/05/2002	9178	Sandy's Towing
1018-20	09/01/72	4266	Cannon
1022	11/30/81	7039	Neighborhood ImprovementKentwood
1025	09/29/97	8754	Onyx Group

1028 Division S. The brick and stucco Liberty Theater was built in 1916 by Beecher, Boshoven, and Willer. It lost 17' of its ample lobby in the Division Avenue widening in



1931, and after that was 58' x 136' on a lot 58.58' x 184'. At the rear of the lot was a 10' wide strip running 200' to Sheldon Avenue. The building had oil heat, as well as a coal-stoker with steam. There were two lavatories. The Liberty seated 614, and had the second longest projection in Grand Rapids (110') after the Regent. It was used as a church for a few years after closing as a theater in the mid-1950's. Fire gutted the building at about 4:15 a.m., Friday, April 14, 1961,

with a loss of \$25,000. The roof was burned off and the interior ruined throughout. The building was demolished on Monday, July 23, 1962. (Photo: G.R. Real Estate Board, B 380, December 11, 1954, in GRPL, Local History Collections, Real Estate collection. The color scheme at the time was basic cream, red trim on the doors and framing, green Spanish tile on the roof, and yellow lights on the marquee.)

1028	07/19/62 Sewer line to	1253 be reused.	Pitsch
1040	01/22/71	3690	HousingClisby Hodgens
1046			
1063	05/09/87	7621	Pitsch

1100	01/29/99	8860	H & M Demolition (3 outbuildings)
1111	09/09/85	7422	Pitsch
1115	2-story dwelli	ng. Partial pho	oto in GRPL, 125-E0626.
1118	01/23/74	4546	Pitsch
1120	07/08/82	7145	Riverside
1123-25	09/09/85	7423	Pitsch
1128	10/06/94 2-story comm	8445 nercial building	Building owner removed without permit.
1143	04/06/99 01/02/2001	8871 9054	Allen Sam Smith Construction
1149-51	01/23/68 To reuse sew	2613 ver line. Two b	Staggs uildings.
1152	01/05/89	7856	
1152-60	06/29/70	3538	James F. Lasater

- 1210 02/01/2002 9138 Bierlein Julian's Bar. Julian Toscano, owner.
- 1211 Old Scottie's Restaurant and Lounge. Photos in F.D. file, GRPL 125-E2275. Interior (1940) photo in GRPL, 125-E2274.
- 1212-14 07/22/70 3560 Pitsch 1216-18 06/08/65 1945 Capitol 1220-22 04/05/65 1908 **Russell Paris** 1224 03/18/65 1900 Andy Dykema 1224-32-36-42 **Carl Valentine** 11/07/96 8682
- 1225 09/15/2003 9251 Pitsch
- 1240 Division S. Construction started Monday, October 6, 1997, on a new McDonald's restaurant, scheduled to open in late December. Franchise owners are Clara and Joe Shelton, who also operate the restaurant at 415 28th S.E.

1242

1254 11/09/61 610 Capitol

1304	09/28/92	8298	Pitsch	
------	----------	------	--------	--

- 1305 02/06/70 3378 R.E. Westgate 1-story cement block store.
- 130702/06/703379R.E. Westgate1½-story frame dwelling.Could not find sewer line.
- 1319 04/02/62 1016 R.E. Westgate
- 1326-30 04/--/93 ---- no permit Old Farm Crest Baking Co. building, southeast corner of Division & LaBelle.
- 1329-31 Gas station and auto repair.

1400	05/24/2002	9170	Pitsch
1404			
1405	03/16/2001	9058	Pitsch
1410	Partial photo i	n GRPL, 125-F	1017364A.
1412			
1420	Photo: GRPL	, 125-C008910	
1430	Partial photo i	n GRPL, 125-C	008910.
1516-44	04/15/80 No water cuto	5868 #	Houting & Meeusen
	04/15/80 No water cuto	5874	Pasko
1547	10/30/75 Town Talk ga	4963 s station.	Cannon
1558	08/14/97	8739	Courtade
1565	09/24/80	5976	Dan Courtade
1575		7435 it block factory. , 125-H000131	
1589	10/03/85 No cutoff.	7434	Courtade

1603	10/25/99 Fire-damaged	8950 I tire repair sho	Courtade p.
1622	07/21/2000	9009	Melching
1634	05/24/99	8896	Melching
1638	07/21/2000	9010	Melching
1660	08/18/64 No sewer.	1817	Sidney Maczka

1706 02/06/70 3380 Capitol

1715-17 Duplex.

1719 Asbestos-clad 1- & 2-story dwelling at rear of 1715-17.

1725 Division S. This house stood where the Sullivan Funeral Home was later built. It was torn down about 1935. (Photo: GRPL 237 (Pitsch/Capitol), unnumbered.)



1740 02/26/2002 9144

Specialized Demolition

1741

1743

1751 2-story frame dwelling.

1815	10/11/66 1-story frame	2285 dwelling, n.w.	Holland American Wafer Co. corner of Division & Elm.
1828			
1830			
1832			
1839	12/12/84	7328	Kentwood
1904	05/10/2001	9084	H & M
1917-f	10/30/73	4488	Aalsburg
1919-27	04/11/72	4157	Pitsch
1930-32	05/06/71	3852	Cooke
1935			
1936	09/01/88	7804	
1941	Removed to b	ouild 1939 Divis	sion S. in 1957.
1945	Removed to b	ouild 1939 Divis	sion S. in 1957.

1950 Division S. This house was torn down about 1935 and replaced by the Four Star Theater. (Photo: GRPL, Pitsch/Capitol collection, Series 20.)



1950 Division S. A brick theater, built as the Four Star Theater. 1978 owner Old Kent Bank Trust Acct. Dept. Lot size 125 x 141, 17,625 square feet. Building size 100 x 120,



8,750 square feet. Hot water heat, coal fuel. Built c. 1943 (incorrect--earlier). Concrete floor. 800+ seats. Air conditioned. 30 off-street parking spaces. Assessed valuation \$17,500, asking \$39,900. The night club City Lights, owned and operated by Robert A. VanDrunen, closed in March, 1992, and the building was for sale for \$295,000 in December, 1992. It was purchased for

\$200,000 in late 1993 by Rushing Wind Ltd., a non-profit organization founded by executives of Teledial America. They lease the building to the Joy Youth Center for a dollar a year. (Photo: G.R. Real Estate Board, No. 10066, November 27, 1978, in GRPL, Real Estate collection. Another photo is in GRPL, 125-E2045.)

1951	01/31/68	2617	Houting & Meeusen
1956	09/23/2004	9371	Pitsch
1958-62	02/08/71	3782	Cooke
1968-70	02/08/71	3783	Cooke
1972-74	02/08/71	3784	Cooke
1976-78	02/08/71	3785	Cooke

2000-02	09/03/70 Photo in GRF	3601 ₽L, 125-C03074	Cooke 41.
2004-06	09/03/70	3602	Cooke
2008-10	09/03/70	3603	Cooke
2014-16	09/03/70	3604	Cooke
2018			
2054			
2064	04/27/72	4167	Dohm
2136-38	12/05/90	8108	Cordes
2143			
2150	11/09/78 10/31/78	5651 5661	Ace Wrecking Ace Wrecking (voided)

- 2151 Division S. The Masjid Muhammad Islamic Center was destroyed by a \$307,500 fire at 1 p.m. on Saturday, April 5, 2003. The cause was finally determined to be a candle accidentally left burning in the basement.
- 2151-57 02/23/2004 9292 H.P. Construction 2151 had been completely destroyed by fire and was demolished soon after due to the safety hazard. 2157 was a 2-story commercial structure left standing alone at the northwest corner of Division & Sutton.

2213	05/08/74	4539	Velting Contractors
2224	09/01/90 Front part of b	8078 wilding	Koster
	05/24/99	8895	Melching
2243	05/23/63 To reuse sewe	1583 er line.	Robert J. Ide
2248			
2307			
2333			
2340	Photos in GRI	PL, 125-C0185	88 and C018592 I.
2348			
2350			

South of Burton Heights by the 1850's, Division Avenue was part of the Plank Road that connected Grand Rapids and Kalamazoo. Wood planks, 16 feet wide and three inches thick, were laid down the entire distance. Stagecoaches made several trips daily.

2400 Division S. This historic 2-story frame structure was a to[[house on the old Plank Road.

2400	10/14/93	8365	Courtade
2420	07/24/75 No water cuto	4875 off.	Cannon
2430	06/01/65	1940	John VanBlaay & Sons

2500

The Division Avenue Plaster Creek Bridge, built for US-131 and situated on the Grand Rapids / Wyoming city boundary, was nominated in 1999 for the National Register of Historic Places as an historic highway bridge. (Cf. GRP, Thursday, November 18, 1999, p. A24.)

2612	10/03/67	2523	R. Velting Excavating Co.
2630			
2636			
2650			
2680			
2686	11/09/66 Septic tank.	2312	John Verhey
2830			
2894	06/01/65 No sewer.	1941	Charles Brink